

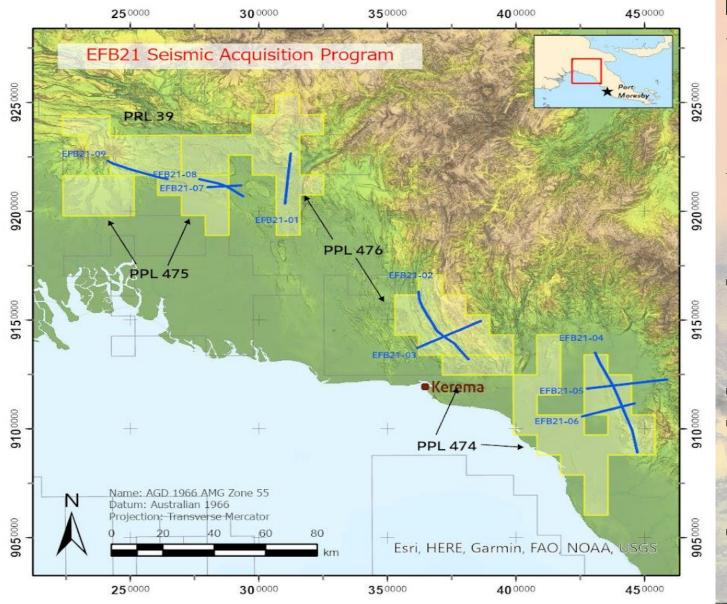
17th Papua New Guinea Resources & Energy **Investment Conference 10-13 December 2023 Sydney International Convention Centre**

"Petroleum Exploration Update"



PAPUA NEW GUINEA

The Eastern Fold Belt 2021 (EFB21) Seismic Survey Project in the Gulf Province by Operator-ExxonMobil PNG Ltd



Exploration licenses;

- ✓ PPL 474 (Whale & Wolverine/Bear prospects) & PPL 476 (Wildebeest prospect),
- ✓ PPL 475 (Whitetail) & PRL 39 (Kereru Deep prospect)
- Acquired in total 247 line kms of 2D onshore seismic
- Contractor: Oilmin
- Recording subcontractor: S³ or Smart Seismic Solutions (CGG)
- All field activities completed in May 2023.

The Nanamarope 3D seismic survey in the waters along the coastal land of Central Province, near Kupiano, Rigo & Abau Districts



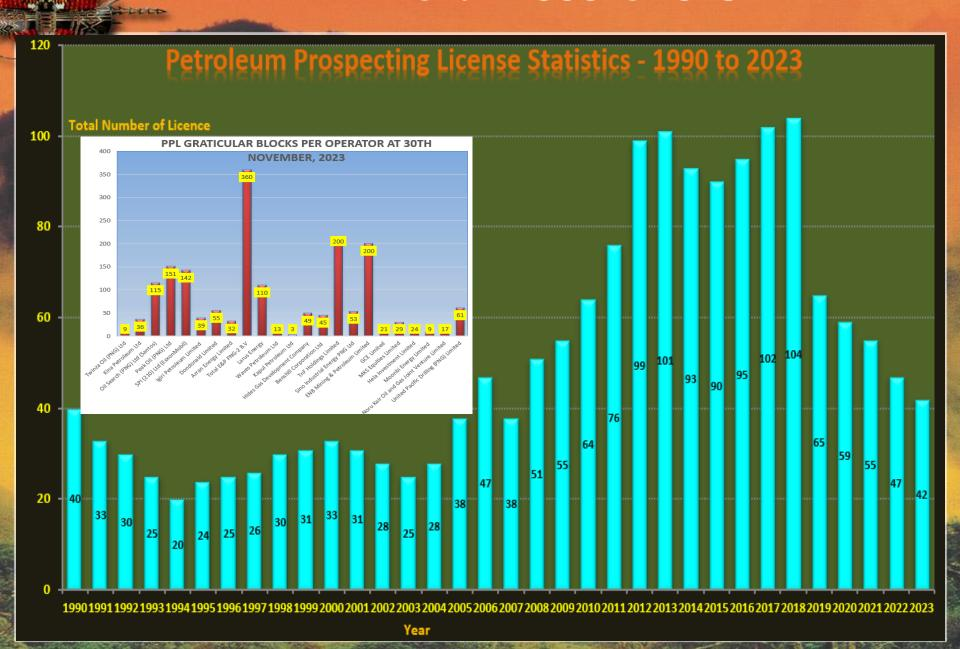
- In PPL 579 acreage; Operator- Larus Energy
- By Searcher
 Seismic under a
 multi-client, SI
 Consent (S150,
 OGA)
 arrangement
- Commenced mid May 2023
- Covered a total of 29 lines within an area of 1,927.1 km²
- S. Contractor: PXGEO Asia Pty. Ltd.



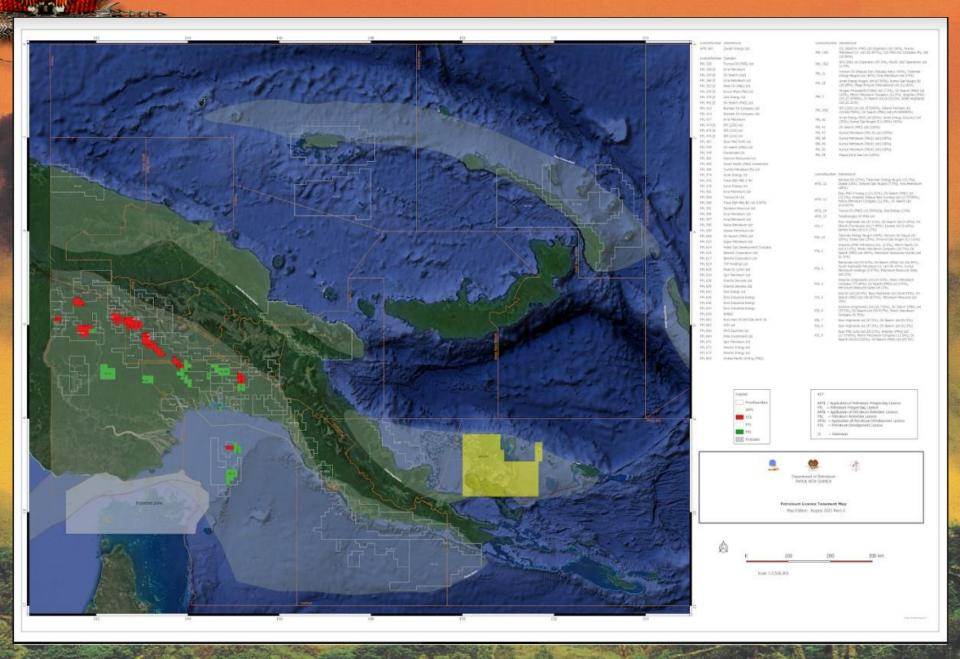
\$150, OGA: \$1, Instrument of Consent (IOC) signed by Minister for Multi-Client (MC) Speculative Geophysical Surveys in the GoP for Exploration Purposes

- ❖ Two new IOC's have been signed by the Hon. Minister, K. Kua on 27th April, 2023; issued to two multi-client geophysical companies, as requested through application:-
 - 1. Searcher Seismic Pty Ltd and
 - 2. TGS-NOPEC Geophysical Pty Ltd,
- To explore for oil and gas within PNG waters to kick start exploration after a 3-year lull during the COVID-19 pandemic;
- The DPE provided the very first IOC in 2006;
- ❖ To date, more than 50,000 kms of multi-client 2D, 10,000 km² of 3D seismic and over 60,000 square kilometers of airborne data have been acquired over PNG.

PPL Trend – 1990 to 2023



Petroleum License Tenement Map





Thank you!



DEPARTMENT OF PETROLEUM AND ENERGY PAPUA NEW GUINEA